

UMEÅ - VINDELN - SWEDEN

Team Officials meeting – 2020-02-22





Roll-call

- Austria
- Bulgaria
- Czech Republic
- Estonia
- Finland
- Germany
- Italy

- Japan
- Latvia
- Lithuania
- Norway
- Russian Federation
- Sweden

- Switzerland
- Turkey
- Ukraine
- Romania







Presentation of officials

ED – Andreas Lundholm


AED – Bert Eriksson

SEA – Staffan Tunis

IT EA – Håkan Blomgren

JURY

Ove Sætra NOR Richard Klech CZECH Tapani Partanen FIN






Start time, Sunday 2020-02-22

10.30 First start HD18 – EYSOC

10.30 Quarantine closes

10.30 First start HD20 – JWSOC

12.00 First start hd21 – wCup



Transportation to competition center

7.30/8.00

BUS 1 - First Camp (7.30) and Scandic Syd
(8.00) to Competition Centre in Vindeln

BUS 2 - Scandic Syd to Competition Centre

8.00 in Vindeln

9.00

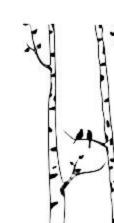
BUS 3 - Scandic Syd to Competition Centre in Vindeln

14.00 BUS 2 and BUS 3: Competition Centre Vindeln to Scandic Syd

BUS 1: Competition Centre Vindeln to First Camp and Scandic Syd

Road 363 to Vindeln – 45-60 min by car Tavelsjö lake monster – YouTube











Arena overview

No shower at Bath house





ORIENTERINGSKLUBB



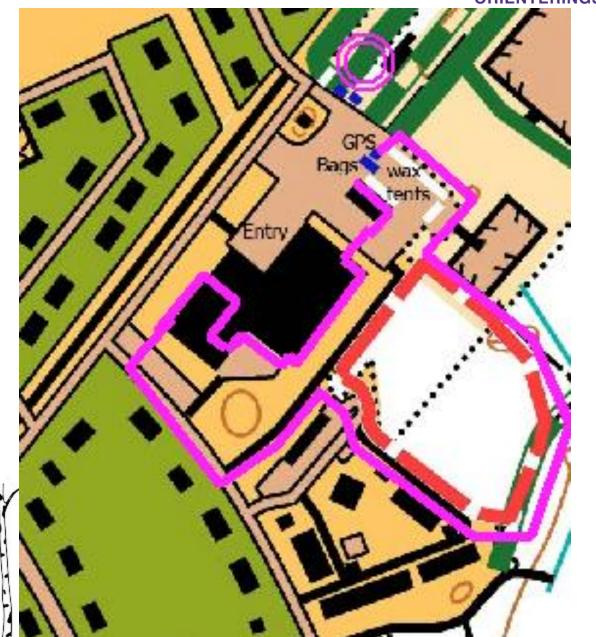
Quarantine

Open 9.30

Last check in 10.30

Ends at last start

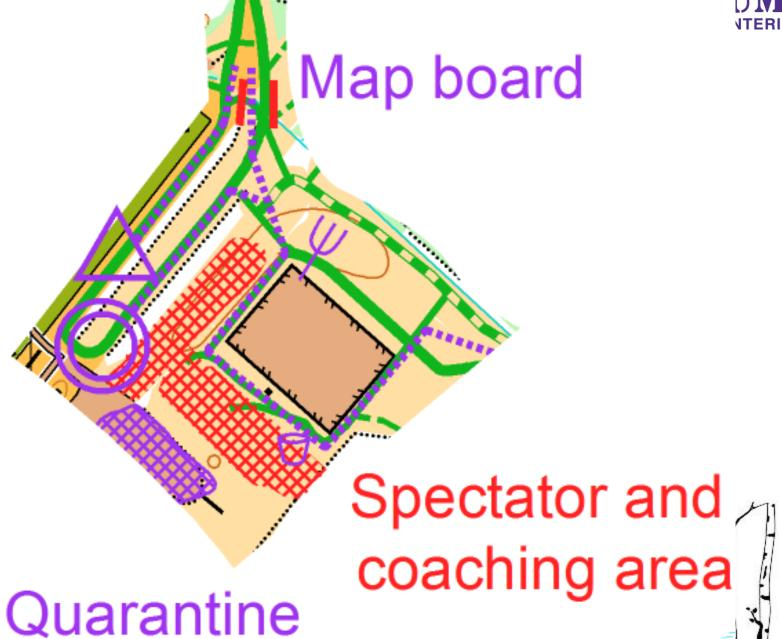








Arena







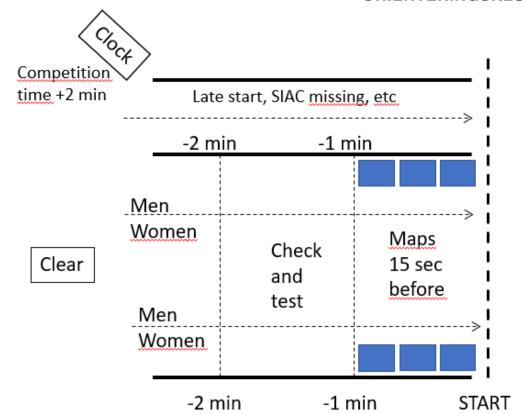
SK·Bjöner

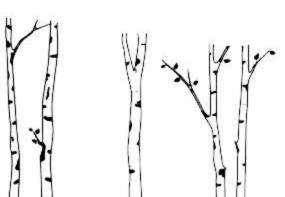
Competition


time


Start procedure












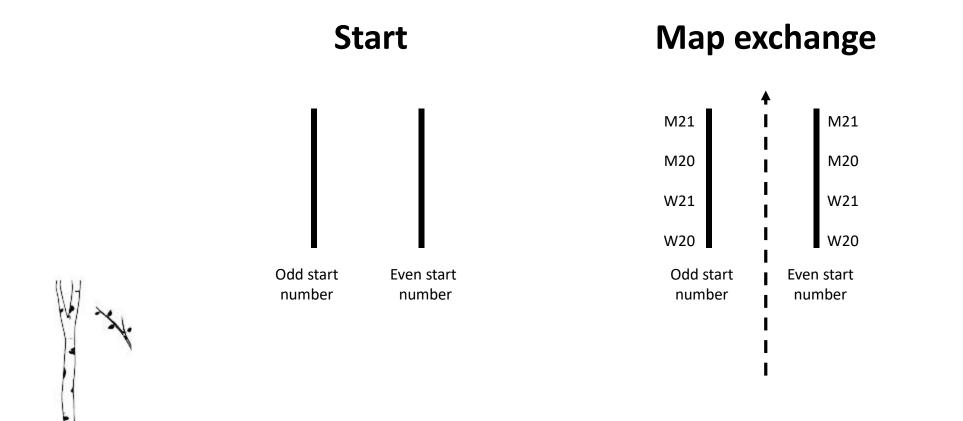








Map Exchange – M21, W21, M20, W20



Weather Vindeln

- As of 2020-02-22
- 18.00

kl. 04	-2 °C	0 mm Sön 03 - Sön 04	→ 3 (6) m/s
kl. 05	-3 ℃	0 mm Sön 04 - Sön 05	→ 3 (6) m/s
kl. 06	-3 ℃	0 mm Sön 05 - Sön 06	→ 3 (6) m/s
kl. 07	-3 °C	0 mm Sön 06 - Sön 07	→ 2 (6) m/s
kl. 08	-3 ℃	0 mm Sön 07 - Sön 08	→ 2 (5) m/s
kl. 09	~2 ℃	0 mm Sön 08 - Sön 09	→ 2 (5) m/s
kl. 10	20° €	0 mm Sön 09 - Sön 10	→ 3 (6) m/s
kl. 11	2 1℃	0 mm Sön 10 - Sön 11	→ 4 (8) m/s
kl. 12	2 ℃	0 mm Sön 11 - Sön 12	→ 4 (9) m/s
kl. 13	2 ℃	0 mm Sön 12 - Sön 13	→ 4 (10) m/s
kl. 14	2 ℃	0 mm Sön 13 - Sön 14	→ 4 (10) m/s
kl. 15	2 ℃	0 mm Sön 14 - Sön 15	→ 4 (10) m/s
kl. 16	2 1℃	0 mm Sön 15 - Sön 16	→ 3 (9) m/s





Equipment deposits

9.30 Snow mobile will take skibags into the woods It leaves from speaker vagon

There will also be a deposit at arena. One common area for all teams. Closed skibags to be delivered at latest 10.30.








Courses


Class	Distance (km)	Shortest sensible route [km]	Total climb [m]	# of controls	Est. winning time
M21	23	27,6	365	31	90
W21	20	25,1	279	30	90
M JWSOC	17,3	22,4	316	25	70
W JWSOC	14,6	17,6	191	23	70
M EYSOC	11,5	14,5	137	19	52
W EYSOC	9,2	11,1	134	17	50

15% broad70% narrow15% snow mobile















Terrain

The long distance offers northern coniferous forest with moderate to locally strong hump. The northern area has some steep ridges, deep death ice pits and varied visibility, while other parts are fairly flat with good visibility. In the area there is a dirt road that today is fully accessible.








Note

Some of the slopes in the northern part are VERY steep.

Dangerous areas are marked as forbidden areas, and are out of bounds.

The most critical parts are marked in the terrain with blue/yellow ribbons

Some of the tracks are marked with sign "steep slope".








Maps

1:12 500 5-metre contour interval A4 size (21 x 30 cm)







Finish procedure

Time will stop when passing the finish line

Due to Swedish championship, there will be a in-hole unit in the finish area – DO NOT USE





Note

Snow mobile traffic Raindeer Swedish Championship Fair play ID for Doping controls







Scandic Syd

Equipment must not be placed in the hallways at Scandic Syd This is due to safety precautions

The room "HAGA" are open for equipments

At 23.00 skibags will be collected by staff.



Closing

Good luck!

