# JWOC2020 OFFICIAL CAMP3 KOCAELİ







## OFFICIAL TRAINING CAMP 3

The Third official JWOC2020 training camp will take place in the period 13 – 17 April 2020. The training camp 3 will kick off with several highquality training opportunities during 5 days in the Kocaeli Region. Maps was drawned with JWOC 2020 mapping team and the courses are to be planned by our JWOC2020 course-planner team.

## **EVENT CENTER**

Event Center is Gebze Tecnical University (GTU) same as JWOC 2020 event center. GTU has around 5.000 student during education period in Gebze. Distance from the Event Centre to the city centre Gebze is 4-5 km.

#### COORDINATE: 40°48'33.8"N 29°21'55.6"E





## **PROGRAM**

Dat e	Tim e	Event	Plac e
12 APRIL SUNDAY	ARRIVAL		
12 APRIL SUNDAT	18:00	TECHNCAL MEETING	EVENT CENTER
	10:00-12:00	INTERVAL	CUMAKÖY-2
13 APRIL MONDAY	15:00 - 16:00	SPRINT	DARICA*
14 APRIL TUESDAY	10:00-12:00	MIDDLE	KARTEPE*
14 APRIL TOESDAT	15:00 - 16:00	SPRINT	BAHÇECİK*

15 APRIL WEDNESDAY	11:00 - 14:00	LONG	CUMAKÖY-1*
16 APRIL THURSDAY	10:00 - 12:00	MIDDLE	DURHASAN*
	15:00 - 16:00	SPRINT	GEBZE WEST
17 APRIL FRIDAY	10:00 - 12:30	RELAY	CUMAKÖY-2*
18 APRIL SATURDAY		DEPARTURE	

\*SportIdent system will be used at the trainings.

## **TERRAINS**

#### STAGE-1

PLACE: CUMAKÖY 2 – GEBZE

TRAINING: INTERVAL

TIME: 10:00 - 12:00

#### COORDINATE: 40°55'52.7"N 29°31'25.6"E

#### Scale:1/10000 Contours:5m

The terrain is mostly broad-leaved woods, there are lots thick vegetation and there are also open areas for grazing. The area is stony and abundance of details and some undergrowth vegetation areas Rocky fields are the major features in some parts.Runnability from good to excellent, excellent visibility. Rather varied area, relatively fast, first time used in August in 2019.



## STAGE 2

PLACE: DARICA TRAINING: SPRİNT DISTANCE TIME: 15:00-16:00



#### COORDINATE: 40°45'20.8"N 29°22'53.3"E

#### Scale:1/4000 Contours:2.5m

In the center of the village of Darica most of the terrain is paved, there are narrow streets near Marmara sea. Excellent runnability and visibility. Human density is high. The part near sea is hilly other parts are mostly flat. Scattered urban areas able to good route choice challegences. The terrain is first time used in August in 2019.

## STAGE 3

PLACA:KARTEPE

**TRAINING: MIDDLE** 

TIME: 10:00 - 12:00



#### Scale:1/10000 Contours:5m

The terrain is mostly broad-leaved woods and rather varied area. Rather varied green tone. Dark green mostly diffucult even walk. There are also open areas for grazing. The area has some undergrowth vegetation areas. Runnability and visibility vary from good to poor but relatively fast. Simple contour features and many details makes terrain tricky. The terrain is first time used in August in 2019.

## **STAGE 4**

PLACE: BAHÇECİK – İZMİT TRAINING: SPRİNT TIME: 15:00-16:00





#### COORDINATE: 40°40'02.8"N 29°54'40.9"E

#### Scale:1/4000 Contours:2.5m

In the center of the village of Bahçecik most of the terrain is paved, there are narrow streets. Excellent runnability and visibility. Human density is high. Scattered urban areas able to good route choice challegences. The terrain is first time used in August in 2019

## STAGE 5

PLACE: CUMAKÖY 1 – GEBZE TRAINING: LONG TIME: 11:00 COORDINATE: 40°54'32.2"N 29°29'37.1"E

#### Scale:1/10000 Contours:5m

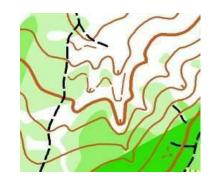
The terrain is mostly broad-leaved woods and rather varied area. Rather varied green tone. Dark green mostly diffucult even walk. There are also open areas for grazing. The area has some undergrowth vegetation areas. Runnability and visibility vary from good to poor but relatively fast. Simple contour features and many details makes terrain tricky. The terrain is first time used in August in 2019.

## STAGE-6

PLACE: DURHASAN - GEBZE TRAINING: MIDDLE DISTANCE TIME: 10:00 - 12:00

COORDINATE: 40°48'57.5"N 30°02'57.2"E

Scale:1/10000 Contours:5m





The terrain is mostly broad-leaved woods and rather varied area. Rather varied green tone. Dark green mostly diffucult even walk also there are some thorny trees. There are relatively big river. Rich path network. Few slopes. Runnability and visibility is often very low. Simple contour features and many details makes terrain tricky. The terrain is first time used in August in 2019.

#### **STAGE 7**

PLACE: GEBZE WEST PART TRAINING: SPRİNT DISTANCE TIME: 15:00-16:00 COORDINATE: 40°47'46.1"N 29°24'52.2"E Scale:1/4000 Contours:2.5m

In the west of the Gebze centrum most of the terrain is paved, there are narrow streets with a lots of stairs. Terrain is located at slope and very step. Excellent runnability and visibility. Human density is high.Scattered urban areas able to good route choice challegences.


The terrain is first time used in August in 2019.



## STAGE-8

PLACE: CUMAKÖY 2 – GEBZE TRAINING: RELAY TIME: 10:00 – 12:00 COORDINATE: 40°55'52.7"N 29°31'25.6"E Scale:1/10000 Contours:5m

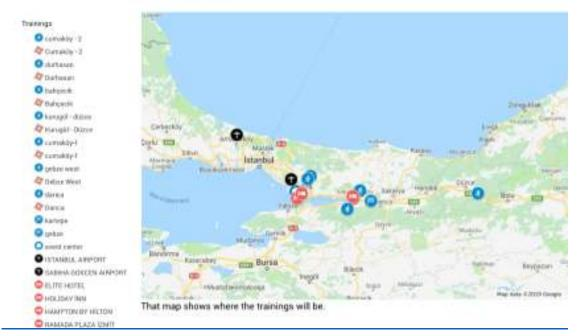
The terrain is mostly broad-leaved woods, there are lots thick vegetation and there are also



open areas for grazing. The area is stony and abundance of details and some undergrowth vegetation areas Rocky fields are the major features in some parts.Runnability from good to excellent, excellent visibility. Rather varied area, relatively fast, first time used in August in 2019.

## DYNAMİC MAP

https://drive.google.com/open?id=1096AI0GrVTELI89DIEdolA KHeifgceG&usp=sharing



## JWOC 2020 Official Camp

## **PUNCHING SYSTEM**

Sport Ident punching system will be used in all stages.


## **CLOTHING**

There are no special regulations applying to runners concerning the type of clothing they choose to wear. But the organisers recommend use of long trousers for the trainings. It is forbidden to use shoes with spikes in the Sprint competition and in Sprint training areas.

## ACCOMMODATION

The Organizing Committee offers several options for accommodation. Teams can choose hotels vary from 5 to 2 stars.

	ACCO	MMODATION	
	ELITE	HOTEL ****	
ТҮРЕ	ROOM TYPE	FULL PANSION (A) (Except Lunch)	B & BREAKFAST (B)
A1-A/B	SINGLE	57€	52€
A2-A/B	DOUBLE	44 €	39€
A3-A/B	TRIPLE	36€	31€
	RAMAI	DA PLAZA ****	
TYPE	ROOM TYPE	FULL PANSION (A)	B & BREAKFAST (B)
B1-A/B	SINGLE	55€	50€
B2-A/B	DOUBLE	40€	35€
B3-A/B	TRIPLE	35€	30€
	HOLI	DAY INN ****	
TYPE	ROOM TYPE	FULL PANSION (A)	B & BREAKFAST (B)
C1-A/B	SINGLE	57€	52€
C2-A/B	DOUBLE	44 €	39€
C3-A/B	TRIPLE	36€	31€
	LAMEC HO	TEL BUSINESS****	
TYPE	ROOM TYPE	FULL PANSION (A)	B & BREAKFAST (B)
D1-A/B	SINGLE	40€	35€
D2-A/B	DOUBLE	30€	25€
	HAMPTO	N BY HILTON ***	
TYPE	ROOM TYPE	FULL PANSION (A)	B & BREAKFAST (B)
E1-A/B	SINGLE	40€	35€
E2-A/B	DOUBLE	30€	25€
	SEKAP	PARK HOTEL **	
TYPE	ROOM TYPE	FULL PANSION (A)	B & BREAKFAST (B)
F1-A/B	SINGLE	35€	30€
F2-A/B	DOUBLE	30€	25€
F3-A/B	TRIPLE	25€	20€
	KARTE	PE PARK HOTEL	
TYPE	ROOM TYPE	FULL PANSION (A)	B & BREAKFAST (B)
G1-A/B	SINGLE	35€	30€
G2-A/B	DOUBLE	30€	25€























## MAPS

OC will provide printed maps for all courses on cost shown below.

Each Map 10 € Full Package (8 maps) 60 €

## FEES AND REGISTRATION

On registration, please specify the number of athletes taking part in all training sessions (training package) or in each of the training sessions separately.

Registration for the training sessions must be sent to info@jwoc2020.org

You may reach to registration form via <u>http://www.jwoc2020.org/wp-</u> <u>content/uploads/reg\_form\_training\_camp\_3-1.xlsx</u>

Deadline for application is on Wednesday 01 April 2020. Deadline for payment is on Monday 06 April 2020. Organizing Committee (OC) will send an invoice in 3 days. Late application will be evaluated according to availability/current conditions and all prices will be rised up 50 %. OC appreciate your early registration.

## TRANSPORT

Gebze is easy to reach by car and rail being located 65 km south west of Istanbul connected by direct highway and railway. The nearest international airport is Sabiha Gokcen.

Transport from/to the international airports will be provided on demand for extra fee shown below.

TRANSPORT/TRANSFERS	
Istanbul Airport to/from Izmit (124 km) One Way (1 per person)	30€
Sabiha Gokcen Airport to Izmit (66 km) One Way (1 per person)	15 €

## **PAYMENT DETAILS**

#### **Recipient:**

Owner's name: Turkey Orienteering Federation

Owner's address: Güvenevler Mah. Güneş Sok. No:1/2 Çankaya/ANKARA

Bank name: Türk Ekonomi Bankası (TEB)

IBAN number: TR89 0003 2000 0000 0067 4849 05

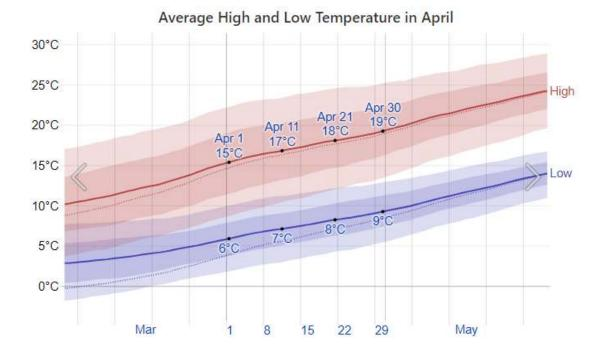
## **CLIMATE AND WEATHER**

Gebze's climate is classified as warm and temperate.

Daily high temperatures *increase* by 4°C, from 15°C to 19°C, rarely falling below 9°C or exceeding 25°C.

Daily low temperatures *increase* by 3°C, from 6°C to 9°C, rarely falling below 2°C or exceeding 13°C.

For reference, on July 30, the hottest day of the year, temperatures in Gebze typically range from 19°C to 29°C, while on January 22, the coldest day of the year, they range from 2°C to 8°C.



E mail: <u>info@jwoc2020.org</u> Web Site: <u>http://www.jwoc2020.org</u> <u>Whatsapp: +905434989968</u>



# - SEE YOU IN GEBZE / KOCAELI-