

European Youth **ORIENTEERING** Championships

BULLETIN 1







ORGANISERS

Hungarian Orienteering Federation Salgótarjáni Dornyay SE Balassagyarmati Balassi Bálint KSE Nógrád County City of Salgótarján

ORGANISING COMMITTEE

Event Director

Technical Director

Event Secretary

Tibor Sramkó tibor.sramko@eyoc2020.hu Gábor Kovács gabor.kovacs@eyoc2020.hu Róbert Goldmann robert.goldmann@eyoc2020.hu

2



EVENT CONTROLLERS

IOF Event Adviser National Controller Jan Fiala (CZE) Máté Bereczki



CONTACTS

eyoc2020.hu info@eyoc2020.hu



EVENT DATES Friday, 19th June 2020 – Monday, 22nd June 2020

EVENT VENUE

The European Youth Orienteering Championships 2020 will be held in Salgótarján.

Salgótarján is the capital of Nógrád County, in Northern Hungary. It's located at the foot of the Karancs mountain, in the Cserhát hills, 250 meters above sea level, 120 km north-east from Budapest, and 10 km south of the border with Slovakia. Salgótarján is surrounded by beautiful forests and hills topped with castle ruins. The town already existed in the Middle Ages, but information on it is scarce possibly because it was a small settlement. The word *salgó* means "shining" in Old Hungarian, while *Tarján* was the name of one of the Hungarian tribes conquering the area.

3

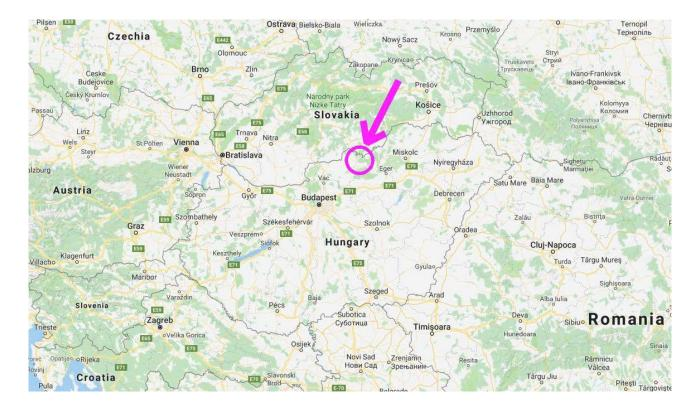
Real development came in the mid-19th century, when a coal mine was opened nearby. The job opportunities provided by the mine and the developing industry began to attract people. The village grew quickly and was granted town status in 1922. Today visitors can see the remains of the mining industry by visiting the Mine Museum. In 1950, Salgótarján became the capital of Nógrád county. In the next twenty years several villages were annexed to the growing city. The coal mines closed years ago. The population is around 34.000 today.

EVENT CENTRE

Salgótarján Sportcentrum, 3100 Salgótarján, Losonci út Accreditation of the teams and team officials' meetings will be held in the Event Centre.



DISTANCES & GENERAL MAP



Nearest international airports to Salgótarján:

- 110 km from Budapest, Hungary
 180 km from Košice, Slovakia
 230 km from Debrecen, Hungary
 290 km from Bratislava, Slovakia
 320 km from Kraków, Poland
- 370 km from Wien, Austria

CLIMATE

End of June in northern Hungary is moderately warm, with average temperatures between 20°C and 23°C, while maximum temperatures up to 30°C is possible. June is one of the rainiest months of the year with an average of 12 rainy days and an average monthly rainfall amount of 80 mm in Salgótarján. As Salgótarján is surrounded by steep hills, temperatures will not feel extreme.

PROGRAMME

FRIDAY	19th June	Team arrivals, accreditation, model event (relevant for long and sprint), technical model
SATURDAY	20th June	Long Distance (first start planned: 09:00) Opening Ceremony, Friendship Party
SUNDAY	21st June	Sprint (first start planned: 15:00)
MONDAY	22nd June	Relay (first start planned: 10:00)

5

COMPETITION RULES

The Competition Rules for IOF Foot Orienteering Events (version valid from 1st January 2020) shall be applied to participation in the European Youth Orienteering Championships 2020, with special attention to Appendix 8.

Competitors representing member Federations of the IOF, defined by the International Olympic Committee as belonging to the European continent, can compete in EYOC. Competitors representing other member Federations of the IOF can participate in EYOC but will not be eligible for European titles, medals or diplomas.

CLASSES AND RESTRICTIONS

W16	women born 2004 or later
W18	women born 2002 or later
M16	men born 2004 or later
M18	men born 2002 or later

Each country may enter a maximum number of 4 competitors in each class and one relay team/class. All participants must be full passport holding citizens of the country they are representing.

Maximum number of officials per team is not limited.

TERRAINS



Medium to big hillsides and valleys between 250-480 m asl with a lot of point features (stones, pits, etc.). Some areas with intricate land forms. Some rocky areas in small parts of the terrain. Beech and oak forest, some open areas. Some dense areas with thickets. Runnability and visibility varies between very good and moderate. Medium density of roads and paths. Typical objects of old mining may occur.



6



Hilly urban terrain between 250-330 m asl: mainly built up urban areas and parks. Hillsides with varying steepness and terraces. Excellent runnability and visibilty. Dense network of roads and paths. Artificial stone walls between the blocks of flats.



Medium hillsides and valleys between 380-500 m asl with a lot of point features (mainly mining objects). Some areas with intricate land forms. Beech and pine forest, mostly with good runnability and visibility. Some open areas and some dense areas with thickets. Dense network of roads and paths.



MAPS

Long: scale 1:10 000, e=5m, according to ISOM2017-2 – new map

Sprint: scale 1:4 000, e=2.5m, according to ISSprOM 2019 – new map

Relay: scale 1:10 000, e=5m, according to ISOM2017-2 – new map

Main mapmaker: Nándor Vancsik

PRELIMINARY COURSE DATA

	Class	Approx. winning time	Approx. length
	W16	35-40 min	5,0 km
	W18	40-45 min	6,0 km
LONG	M16	40-45 min	6,0 km
_	M18	45-50 min	7,0 km

	Class	Approx. winning time	Approx. length
	W16	10-12 min	2,0 km
	W18	10-12 min	2,3 km
SPRINT	M16	10-12 min	2,8 km
	M18	10-12 min	3,0 km

	Class	Approx. winning time	Approx. length
	W16	75 min	3,0-3,2 km
	W18	90 min	4,3-4,5 km
RELAY	M16	90 min	4,3-4,5 km
	M18	105 min	5,0-5,2 km

PUNCHING SYSTEM

SportIdent Air+ punching system will be used in all races. The organiser will provide AIR+ SI cards on request – please indicate upon entering.

Hire costs 10 €/card for the whole EYOC.

GPS-tracking will be used for chosen athletes / teams at the discretion of the Organising Committee.



ENTRIES

Preliminary entry deadline:

24th April 2020. Preliminary entry includes countries' estimated number of competitors in each class and total number of team officials.

Payment deadline:

15th May 2020. After the preliminary entry deadline, all entered Federations will receive an invoice.

Information about payment will be further described in Bulletin 2.

Team names deadline:

9th June 2020.


Payment surcharge:

According to IOF Competition Rule 7.4.

25th April to 9th June: surcharge 20% on new entries and withdrawals receive an 80% refund.

10th June to 15th June: surcharge of 50% on new entries, withdrawals receive a 50% refund. Name changes in this period cost 10 €.

All entries should be submitted through IOF Eventor. Entries will open on 24th February 2020.



ENTRY PACKAGES

A 210 €/participant (competitor or team official) in accommodation A

9

- **B1** 180 €/participant (competitor or team official) in accommodation B1
- **B2** 170 €/participant (competitor or team official) in accommodation B2
- C 150 €/participant (competitor or team official) in accommodation C

ACCOMODATION DETAILS

Α

B1

B2

1-4 bed hotel rooms with own bathroom(250 places available – first come, first served)

- 4-8 bed hostel rooms with shared bathrooms
 - 4-8 bed hostel rooms with bunk beds and shared bathrooms

hard floor in gym with own sleeping equipment and shared bathrooms

Entry fee includes:

- Start fee for all three EYOC competitions
- Model events
- Accommodation between 19th-22nd June
- Full board from dinner on 19th June until lunch on 22nd June
- Friendship party

Entry fee DOES NOT include:

- Cost of local transport
- Hiring of SI Air+ cards

Note:


If a team wants to stay in an accommodation not provided by the organiser (and outside the embargoed areas), they must order and pay for the entry package "C".

TRANSPORT

Teams are recommended to use their own transport throughout the competition, including getting to the quarantines. The event will be very compact with short driving distances – every venue and accommodation will be within 25 minutes. Organisers provide transportation during the official programme of EYOC on request. For costs and details, please contact **info@eyoc2020.hu** after 1st January 2020.

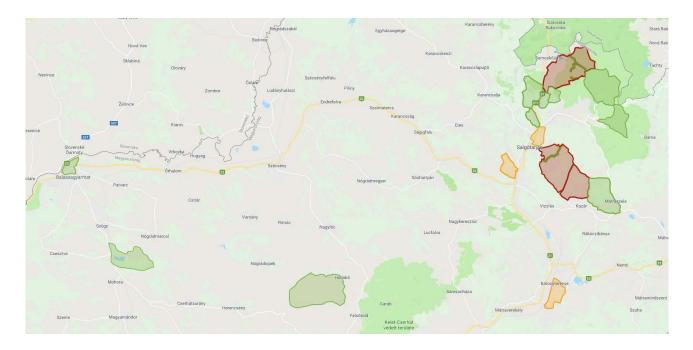
VISA

Please check the following link with a list of citizens of countries, who need visa to enter Hungary: https://konzuliszolgalat.kormany.hu/en



EMBARGOED AND TRAINING AREAS

Visit our Google map to see all embargoed and training areas.



The embargoed areas for Sprint – indicated with orange colour – are permitted for access for competitors, team officials and other persons but may not be used for orienteering trainings or routechoice testing. It is prohibited to stay there with a map, to orienteer (reconnoitre) through the embargoed area or to test route choices running or walking. No organised orienteering of any kind may take place in these embargoed area until after EYOC 2020. New regulations (full embargo) will be in effect on the competition day, described in detail in Bulletin 3.

The embargoed areas for the Long Distance and the Relay competitions -

indicated with red colour: Competitors, team officials, and other persons, who, through knowledge of the terrain may influence the results of the competition, are not allowed to enter these embargoed areas.

Green line through the embargoed area:

It is allowed to cross the forbidden area using this road.

TRAININGS

Two training competitions will be organised in the year leading up to EYOC on relevant terrains and maps.

Salgó Cup 17th November 2019

Nógrád Grand Prix 9th-12th April 2020 www.nogradnagydij.hu

This event with a Sprint, a Middle Distance and a Long Distance race will also serve as the selection races for the Hungarian Youth Team.

Training camps:

The organisers will organise two official training camps with a fixed programme in the following periods:

1st training camp:	13th-16th November 2019
2nd training camp:	13th-16th April 2020

SPORTident punching and timing and big control flags will be used. The organisers also offers accommodation and meals. Further information will be available on the official website (eyoc2020.hu) from September 2019.

Trainings and training camps organised individually must be announced at least two months in advance beacuse the organiser must obtain permissions from the authorities. Please contact **training@eyoc2020.hu**.

It is not possible to organise any traning camps in the forest during September, because of the local hunting season. There are a lot of different training maps and terrains within 50 km of the Event Centre in Salgótarján – see the embargoed and training areas Google Maps link at the start of this section.

Prices for individual training maps:

OCAD file: 150 €/map/team for 2019-2020

You can order setting SI controls and timekeeping. It costs 100-200 €/training regarding the number of participants.

You can ask for help in organising accommodation and boarding. Please contact **training@eyoc2020.hu**.

PUBLIC EVENT

A public event (Multinavigátor Salgó Cup) will be organised on the weekend of EYOC2020 with two middle distance competitions. All information about the public event will be published at the EYOC 2020 website in the autumn and more information will be available in Bulletin 2.

HEALTH INSURANCE

The Event Organiser will not bear any responsibility related to the cost of medical services for the participants. Each Federation is responsible for the health insurance of all their delegates.

NEXT BULLETINS

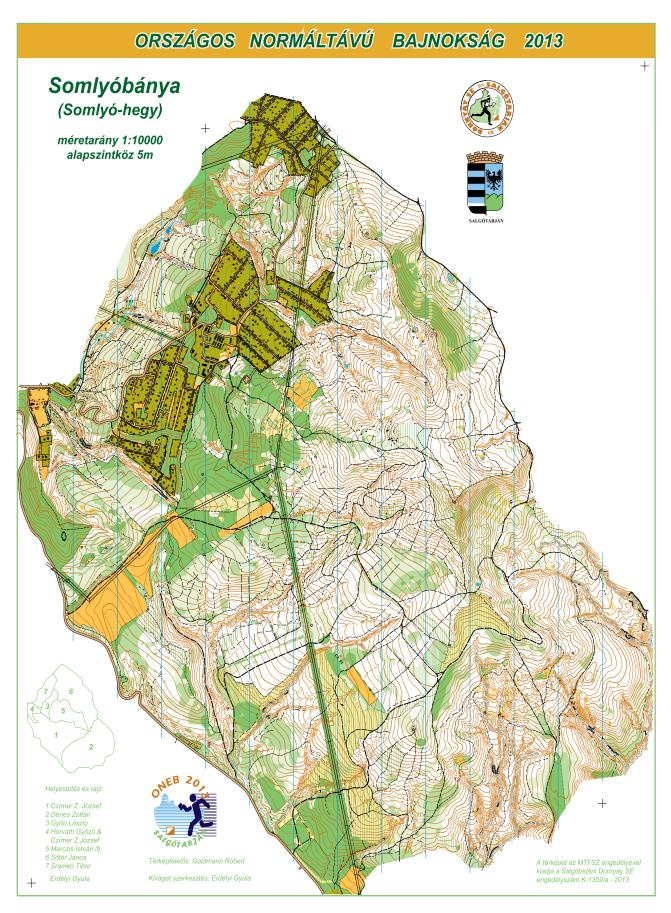
Bulletin 2 will be published in April 2020

Bulletin 3 will be published on 18th June 2020

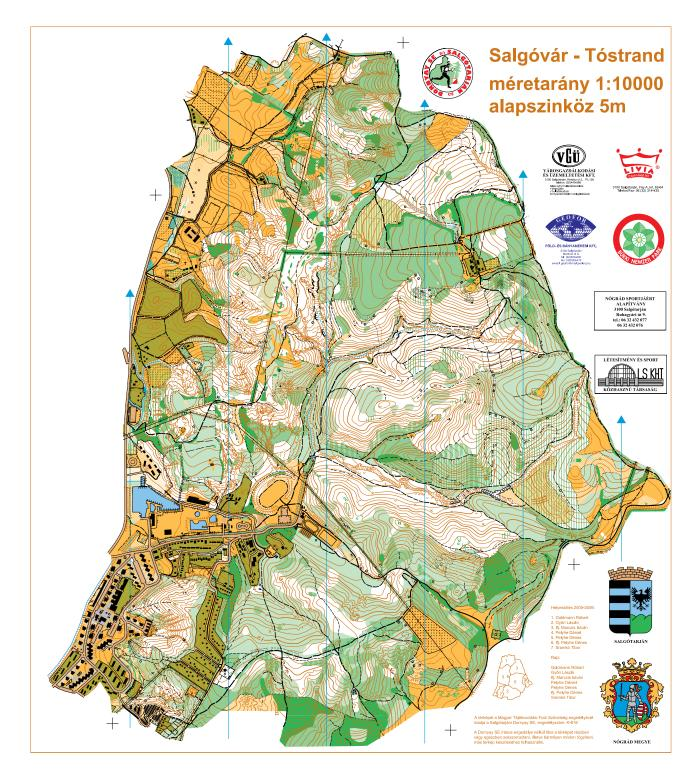


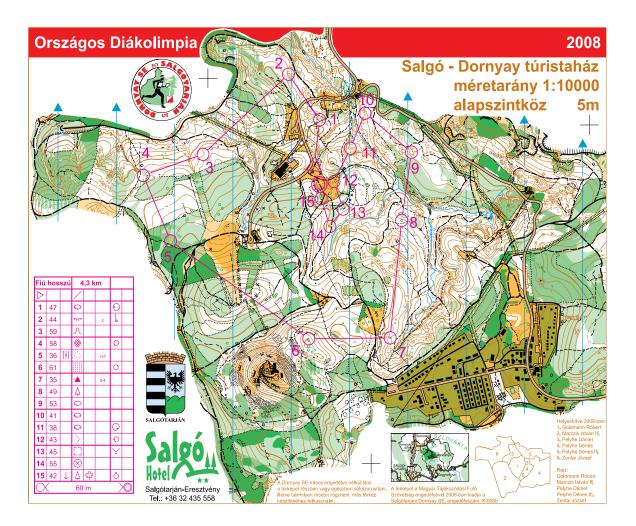
PREVIOUS MAPS OF EMBARGOED AREAS

Long Distance and Relay: Somlya








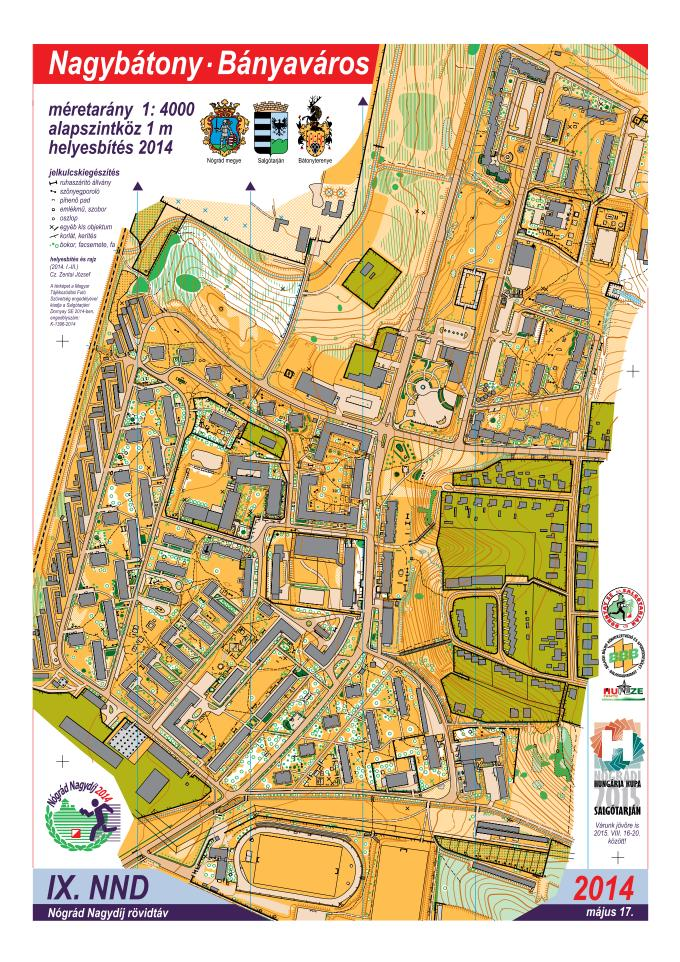





Long Distance and Relay: Kazár West



Sprint: Nagybátony



Sprint: Salgótarján-Belváros



Sprint: Salgótarján-Zagyvapálfalva no previous orienteering map