











Pavasario Taurė (Spring Cup) 2017

2xWRE (MIDDLE and LONG)

29.04.2017.- 30.04.2017.

**Bulletin 2 (2017 March)** 



## **Event organization:**

OK "Medeina

Event director: Dovile Lažinskienė

Courses: Rimvydas Kutka

**IOF Event Adviser: Vitalijus Paulauskas** 



#### **Contacts:**

Rimvydas Kutka +37068544037



## **Programme:**

29.04.2017. Middle distance (WRE). Start 14:00 30.04.2017. Long distance (WRE). Start 12:00



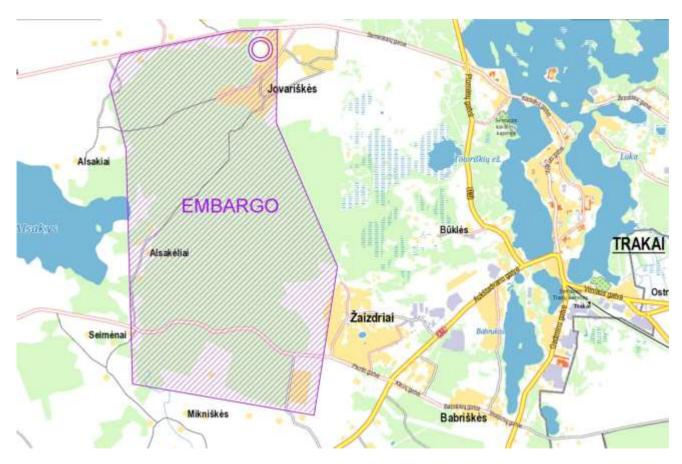
## **Venues- Getting there:**

E1 Zaizdriai, E2 IJovariškės, Trakai district (4 km from Trakai center).





### **Event center / Forbidden area:**





## Terrain / Maps:

#### 1-st day 29.04.2017 (WRE) - Middle distance.

Scale 1:10 000, contours 2,5 m.

For classes MW 12,14, 65+ map scale 1:7 500, contours 2,5.

Map is made late 2016 and spring 2017 using LIDAR data.

Land surface forms are medium and small. There are depressions and hills of various sizes, some of them have very steep slopes. Highest slopes are up to 25 meters. Runnability is middle level.

Terrain was never used for orienteering before. A lot of rides about 10 m wide from forest clearing, Start interval 2 min.

For WRE competitors there will be quarantine zone. Dead line for entering quarantine is 14:30.

There will be model map available in competition centre.

Distance from CC to start 0,5 km.

All runners have to wear bibs.

#### 2-nd day 30.04.2017 (WRE) - Long distance.

Scale 1:15 000 , contours 5,0 m. Classses MW 21(WRE), MW 20E (WRE), MW 21A,35,40 For classes MW 12,14, 65+ map scale 1:7 500, contours 2,5

All other classes Scale 1:10 000, contours 2,5 m.

Map is made late 2016 and spring 2017 using LIDAR data.

Land surface forms are medium to small. There are depressions and hills of various sizes, some of them have very steep slopes. Biggest slopes are up to 30 meters. A lot of uncrossable marshes. Runnability is middle level. Part of the terrain is strictly forbidden to run – Natura 2000 object. Start interval 3 min for all classes.

For MW (WRE) – start times will be generated according to a results of Middle course. For WRE competitors will be quarantine zone. Dead line for entering quarantine is 13:30 Distance from CC to start 1,5 km.

All runners have to wear bibs.



## **Competition classes:**

WM 8\*,10\*12, 14, 16, 18, 20, **20E WRE, 21E WRE,** 21A, 21B\*\*, 35, 40, 45, 50, 55, 60, 65, 70, 75, 80, Dir-1, Dir-2

\* marked distance (The course is marked with a plastic tape in the terrain. The marking is shown with a red line on the map.), control points are placed on the marking.

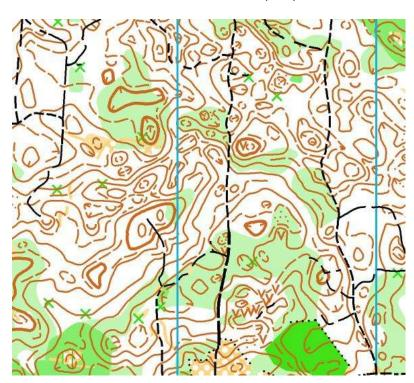
\*\* MW21B – technically easy course,

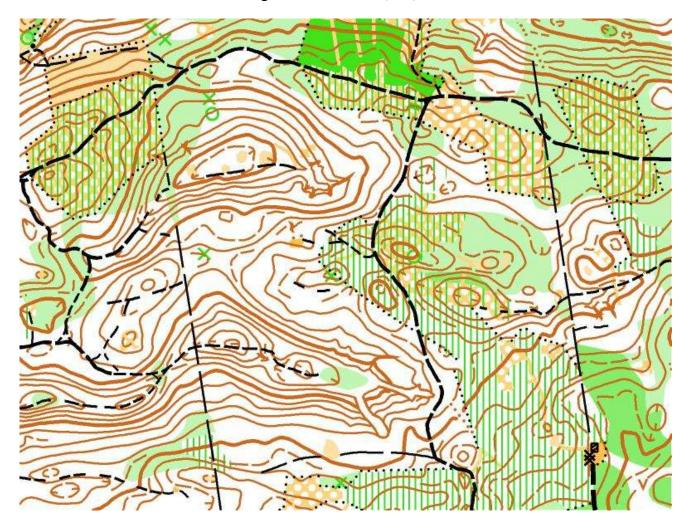
Dir-1, Dir-2 entry is done on the competition day.



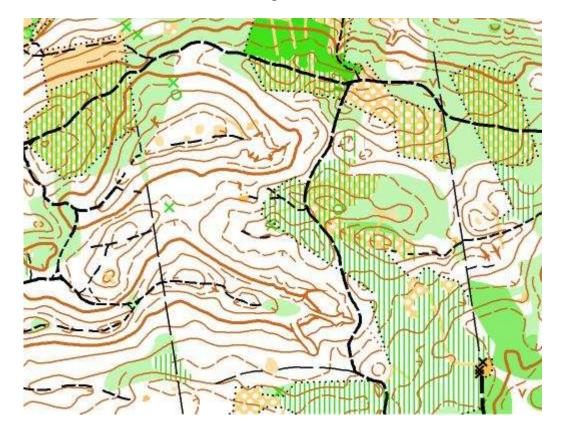
## Map example:

Middle course M1:10 000, e 2,5m





Ilga trasa M1:15 000, e 5m





Courses	Classes	Middle	Long	
1	M20E, M21E	6.3 km 28 KP	13.2 km 28 KP	
2	M35, M40	5.9 km 27 KP	10.4 km 19 KP	
3	W20E, W21E	5.1 km 21 KP	10.0 km 22 KP	
4	M18, M21A	5.1 km 21 KP	10.0 km 22 KP	
5	W18, W21A	4.2 km 16 KP	7.2 km 14 KP	
6	M45, M50	5.2 km 22 KP	9.3 km 16 KP	
7	W35, W40	4.8 km 20 KP	5.2 km 17 KP	
8	M55, M60	4.7 km 21 KP	6.3 km 19 KP	
9	W45, W50	4.2 km 21 KP	5.0 km 14 KP	
10	M65, M70	4.0 km 18 KP	5.3 km 15 KP	
11	W55, W60	3.9 km 17 KP	4.7 km 14 KP	
12	M75, W65, W70	3.1 km 14 KP	3.8 km 10 KP	
13	M80, W75, W80	2.3 km 8 KP	2.6 km 8 KP	
14	M16, M21B	4.2 km 18 KP	5.0 km 16 KP	
15	W16, W21B	3.4 km 16 KP	3.8 km 12 KP	
16	M14	2.8 km 12 KP	3.6 km 12 KP	
17	W14	2.5 km 11 KP	2.9 km 13 KP	
18	M12, W12	1.9 km 8 KP	2.1 km 9 KP	



#### **Entries:**

Online entry is available on the <u>DBTopas</u> website for all classes except Elite. Note: Classes MW20E, 21E must register through IOF Eventor each day separately: : <u>Middle</u>, <u>Long</u>
Deadline for the entries is Monday, 17th April 2017. After 17th April only vacant places will be available, though entry fee will be double (of regular price).

Runners in classes 20E and 21E will be merged to class 21E and will together compete for prize money, however class 20E will be additionally ranked and awarded by prizes separately as well.



# **Punching System:**

SPORTident system will be used. All participants that do not have SI cards may rent it in the event centre.



## **Entry Fees:**

		Till 13.02.2017	Till 03.04.2017	Till 17.04.2017	Extra Fee**	SI rent
	1-100 Entries*	Reduced Price	Regular Price	Late Price		For 1 Day
MW21E	16€	20€	24€	30€	3€	1€
MW 21-60	12€	16€	20€	24€	2€	1€
MW 20E, 65+	10€	12€	16€	20€	2€	1€
MW 14-18	8€	8€	12€	16€	1€	0,5€
MW 12	6€	6€	10€	12€	1€	0,5€
MW 8,10	4€	4€	4€	6€		0,5€

<sup>\*</sup> For the registered 1-100 competitors overall classes according: DB Topas

Dir-1 (easy), Dir-2 (difficult) – prices 10€ per day on the competition day.

<sup>\*\*</sup> entry fee for one day - half price plus extra fee.



## **Payments:**

All international runners groups of 6 people or more should pay entry fee by bank transfer. Smaller groups or individual runners may as well pay cash on arriving in EC. Registration cancelation is accepted until 17.04.2017 through <u>DB Topas</u> website.

Kauno orientavimosi sporto klubas Medeina

Bank name: SEB bank

**SWIFT:** CBVILT2X

IBAN: LT897044060003104436

**Note:** All bank transfers fees must be covered by payer



#### **Prizes:**

3 best runners in all classes will receive prizes in overall ranking.

MW21E (together with MW20E): Money Prizes in overall ranking:

1 st place – € 300, 2 nd place – € 200, 3 rd place - € 100, 4-6 places - € 50.

MW20E will also be ranked and awarded separately.



## **Special Notes:**

Competitors take part on their own risk and responsibility.

There will be no risk or insurance covered by organizers.

GPS-enabled devices (watches etc.) can be carried provided that they have no map display and are not used for navigation purposes.

Parking fee: 1Eur per both days.



## Accomodation/ visas:

Accomodation in Trakai district:

http://www.trakai-visit.lt/en/accommodation

http://www.atostogoskaime.lt/lt/kaimo-turizmas/traku-rajone

List of countries which citizens may enter Lithuania without a visa as well as information on how a visa can be obtained can be found on the following website: <a href="http://www.migracija.lt/index.php?1015128441">http://www.migracija.lt/index.php?1015128441</a>



# Sightseeing and cultural attractions:

Trakai is inscribed on the World Heritage Tentative List.

http://www.trakai-visit.lt/en/trakai
http://whc.unesco.org/en/tentativelists/1821/



# **Training:**

There are good training possibilities in a nearby areas, similar terrains. Competitors who are interested in coming earlier may contact organizers for training maps and accommodation recommendation.



# **General Sponsors:**







# **Sponsors:**













RIMANTAS SU GANDI



# Don't forget to entry these international events:







